SPECIFICATIONS

GNS	SS Performance	
Channels	1598	
GPS	L1C/A, L1PY, L2C, L2P, L5	
GLONASS	L1CA, L2CA, L2P, L3 CDMA	
BeiDou	B1I, B1C, B2a, B2I, B3 ¹¹	
Galileo	E1, E5a, E5b, E5 AltBoc	
QZSS	L1C/A, L2C, L5	
SBAS	Egnos, WAAS, GAGAN, MSAS,	
	SDCM (L1, L5)	
Navic	L5	
L-Band	Reserve	
Positioning Accuracy		
	•	
Code Differential	Horizontal: ±0.25m+1ppm	
GNSS Positioning	Vertical: ±0.50+1ppm	
SBAS Positioning	Typically<5m 3DRMS	
Fast Static and Static	Horizontal: ±2.5mm+0.5ppm	
	Vertical: ±5mm+0.5ppm	
Post Processing	Horizontal: ±8mm+1ppm	
Kinematic (PPK)	Vertical: ±15mm+1ppm	
Real Time Kinematic	Horizontal: ±6mm+0.5ppm	
(RTK)	Vertical: ±10mm+1ppm	
Network RTK (VRS,	Horizontal: ±6mm+0.5ppm	
FKP, MAC)	Vertical: ±10mm+1ppm	
RTK Initialization Time	7s	
Positioning Rate	1Hz-50Hz	
Inertial Measurement	Tilt Angle: up to 60 degrees	
	Accuracy: down to 2-5cm	
	Oata Formats	
Positioning Data	NMEA 0183, PSIC, PJK, Binary Code	
i ositioning bata	RTCM 2.1, RTCM 2.3, RTCM 3.0,	
Differential Correction	RTCM 3.1, RTCM 3.2, CMR, CMR+	
Static	STH, Rinex 2, Rinex 3	
Otatio	OTTI, TAIRCA Z, TAIRCA O	

Operation Mode		
Base	Internal or External radio\ Wifi	
Rover	Rover UHF\Rover Bluetooth	
Static	Static\PPK	

Supported VRS, FKP, MAC, Ntrip

UHF Radio Chracteristics	
TX\RX	2 Watt Transmitting & Receiving

410-470MHz Frequency Range

Farlink\Trimtalk\SOUTH(KOLIDA) **Protocols** 60 channels for Farlink protocol Channels 120 channels for other protocols

l de la companya de	Hardware
Size	13cm*8cm
Weight	0.8kg
Data Storage	4GB SSD internal storage Support external USB storage (up to 32 GB) Automatic cycle storage Changeable record interval Up to 20Hz raw data collection
Communication	5 Indicator lights
	1 Button
	1 Type C USB port
	1 5-PIN LEMO external power port
	1 UHF antenna port
	Soc System
	WEB UI
	WIFI: 802.11 b/g/n standard
	Bluetooth 4.2 standard and Bluetooth 2.1+EDR
	NFC
	Supported USB, FTP, HTTP data
	communication
Voice Guide	Intelligent voice technology provides status indication and operation guide Chinese, English, Korean, Russian, Portuguese, Spanish, Turkish and use define
Environment	Operating: -30°C to +70°C
	Storage: -40°C to +80°C
Humidity	100% condensation
Ingress Protection	IP68 waterproof, sealed against sand and dust
Shock	Survive 2m pole drop on concrete
	Power
Battery	7.4V, 6800mAh unremovable battery
Battery Life	Up to 12-15 hours in rover mode
Fast Charge	4 hours charge to full power

Type-c USB/Power Bank

Field Software

Static Network





USB charge



Field Genius



GUANGDONG KOLIDA INSTRUMENT CO., LTD.

Add: 7/F, South Geo-information Industrial Park, No.39 Si Cheng Road, Tian He IBD, Guangzhou 510663, China Tel: +86-20-22139033 Fax: +86-20-22139032

Email: export@kolidainstrument.com market@kolidainstrument. com http://www.kolidainstrument.com





GNSS Channels

Inertial Measurement No-Need of Calibration

Compact 13 cm x 8 cm

GPS/GLONASS/Galileo/ BeiDou/QZSS/SBAS/Navic constellation support

Farlink Pro UHF Radio 8 to 15 km Working Range 4 GB SSD Internal Memory

Light Weight 0.8 kg

Bluetooth, Wi-fi, NFC wireless communications



Optimized for Use in Challenging Environments

The Newly Developed "Dual Engine" Algorithem **Ensuring You Uncompromisable RTK performance**





The Dual Engine Algorithm

The all new Dual Engine Algorithm inside C7 improve your ability to measure in more place than ever before and allow you to carry on with the highest possible efficiency even in harsh environment.





Multipath Effect Mitigation Technology

This feature is to disentangle direct signal and those reflected from nearby structures, it ensures the accurate result when you are measuring close to buildings or water area.





Anti-vibration Shock

This feature is for robust tracking during high vibrations and shocks. It increases the accuracy stability when you are working on the busy road or construction site or mining site where the heavy vehicles and machinery often pass by.









Exploring & Improving Will Never End

Eight indispensable features have been incorporated into C7. From IMU, radio and even to its size, each element is tailored to alleviate the burdens commonly encountered in the field, ensuring that surveyors can perform their best.





Electromagnetic **Interference Mitigation**

This feature is to help the receiver to keep obtaining correction data signal with high quality, even there is a interference source nearby.





Protection Against Ionospheric Disturbances

This feature is to make correction to lonospheric delay error, and upgrade the positioning accuracy when you are doing network RTK positioning over a long distance (10-40 km).



The 5th Generation **Inertial Navigation Module**

In the past, surveyors would rotate the pole when changing the direction of travel or adjusting the attitude of the receiver, sometimes it disables IMU.

Now the 5th generation IMU eliminates the loss of IMU Status in most scenarios to improve the availability and productivity of IMU. The calibrate-free feature save the time of manually initializing IMU each time.



Powerful Transmitting When GNSS receiver is using signal of bigger number of satellites, the data amount to send and receive by UHF radio increased greatly. Farlink technology is developed

"Farlink Pro" Radio

Farlink technology improves the signal-catching sensitivity from -110db to -117db, so C7 can catch the very weak signal from a base station far way.

to send large number of data and avoid data loss.

In 2024, Farlink Pro protocol has been added in, to enhance the user's productivity further more...





Smaller but More Durable

Thanks to the high-capacity battery and the intelligent power management plan, C7 can work up to 12 hours in RTK radio rover mode, up to 15 hours in static mode. The charging port is Type-C USB, users can choose KOLIDA quick charger or their own smartphone charger or power bank to recharge.

Ultra Light, **Comfortable Experience**

C7 is an ultra light GNSS receiver that leaves the competition behind. Its total weight is only 0.8 kg including battery, 40% even 50% lighter than a traditional GNSS receiver. The light-weight design reduces surveyor's fatigue, increase their mobility, is especially helpful to work in challenging environment.



Ksurvey APP

Field Data Collection & Mapping: The Most Advanced is Here

Measure & Draw: Save Time in Field work and Office





This feature allows you to draw the result map while completing point measurements.

- Before measuring points, users can choose the shape of the target object to be measured from 11 preset figures. The software will guide you to measure points in an order and automatically connect lines and complete the drawing of the figure.
- The .dxf or .dwg maps created on-site can be used directly in office work.
- Users can assign measured objects with different attributes, to different layers for measurement and management, making no mistakes.

CAD Draw: Drafting without a PC

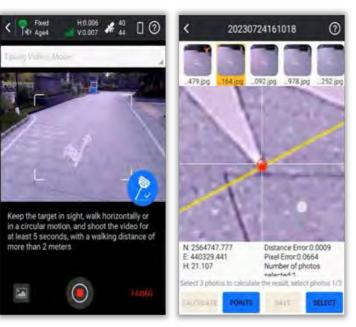




This feature enables CAD drawing capabilities, which were previously only possible on a PC. Now surveyors can edit CAD map on RTK controller or tablet or phones.

- CAD drawing does not require a computer.
- CAD files prepared on office PCs can be edited and managed by users on RTK data collection terminals.
- Drawing tools include up to 11 types of figures and one type of text.

Visual Positioning: Industry-Leading Non-Contact Measurement Technology

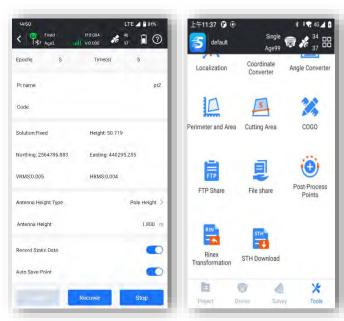


(This function only works with the receiver models that have front-facing camera or dual-cameras)

Photogrammetry Measurements can be conducted by taking pictures or videos. Coordinates of all points in the photos can be acquired.

- Now, target points that are inaccessible due to dangerous environments, poor satellite signals, or impassable terrain can be measured remotely.
- The captured image data can also be used with software like SGO, Pixel4D, DJI Terra, and CC for 3D modeling.
- Image measurement data can also be combined with drone measurement data to address issues of blurriness and deformation in ground data models collected by drones.

Static & PPK Measurement: More Assistance Now is Available



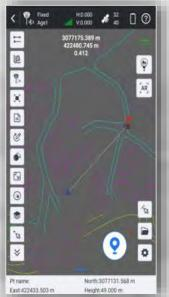
The software provides both static and PPK data collection capabilities.

- Data can be downloaded wirelessly, no need for a PC and cables.
- It is possible to convert .sth files into RINEX files right on the data collector or tablet or your phone, no need of PC.
- Data can be shared with others through mobile Internet.
- The accuracy of PPK data collection is as high as Trimble equipment, the result can be directly imported for use in TBC.

Ksurvey APP

Stakeout: Lighten Your Load, Increase Your Output

CAD Stake-Out: Save Labor Cost and Reduce Errors





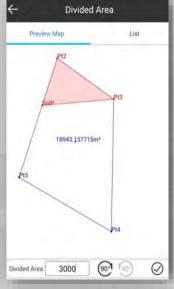
Traditional data collection software requires users to import points or lines to be setout from .csv or .txt files, users need to spend quite a lot of time to edit point and line libraries.

Moreover, for complex shapes such as curves, circles, and polygons, the traditional stake-out process is complicated. Now, our new CAD stake-out program offers a superior solution for surveyors.

- No need for manual editing of point libraries.
- Staking-out geometric shape is faster and easier.
- No need for obtaining coordinate files before work. Staking-out can be done with just a CAD drawing.
- Online maps and CAD drawings can be displayed simultaneously, improving accuracy.
- AR guide lines make staking-out more intuitive.

Area Division: Developed for Professional Cadastral Survey and Stake Out





Select points to form a polygon, and directly identify the area division points for the surveyor to stake out. There is no more need for the user to guess a position to measure, and then to adjust.

- Six methods of division to determine the area division points. The methods are flexible and suitable to different user needs.
- The graphic display is intuitive and understandable.

Live-View Stake-Out: Faster, More Accurate, More Intelligent



(This function only works with the receiver models that have downward-facing camera or dual-cameras)

Users utilize the real-time imagery captured by the camera at the bottom of the receiver and the AR guide lines displayed by the software, to locate the target points.

- When users perform stake-out with a dual-camera GNSS receiver, the software can call upon both cameras to work together. At medium to long distances, the software uses the front-facing camera to indicate the direction of travel, and at close range, it uses the downward-facing camera to find the specific location. This further increases the speed of staking out.
- AR guide lines can be displayed in point staking out, line staking out, and CAD staking out programs.

Additional Features

Compatible with Multiple Devices



The App Now works with GNSS, Total Station, Echo Sounder, GIS Tablet, in future it will work with SLAM Scanner, Terrestrial Lidar Scanner.

Innovations for Better User Experience

- RTK Data Backup
- QR Code Share
- Multiple Basemap Support
- **■** Basemap Adjustment
- Network Mount Point Sorting
- NMEA Output Setting

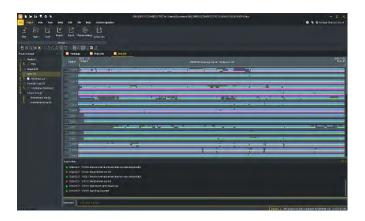
.....

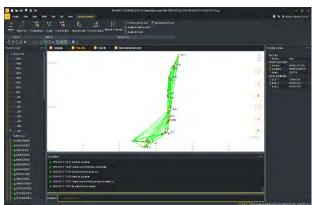
0

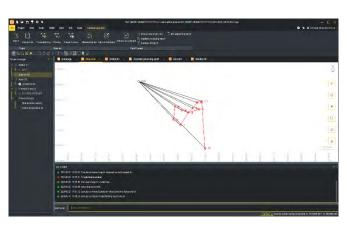


KOLIDA Geo Office (KGO)

Ideal GNSS Data Processor, Help You To Keep Advancing









Data Processing & Reporting

When surveyors need to do post-processing of GNSS data, our software always can provide state-of-the-art technology to help you to produce optimal results.

User just need to import field data, the software will automatically process GNSS baselines.

Once results come out, the software can generate reports.

High Accuracy Guaranteed

RTK check, the unique function in our software, can compare RTK and PPK results to automatically acquire the most accurate coordinates for each target point.

It fills up the gap of poor corrections in RTK or hindered observations in PPK.

This improvement is to provide guarantee for your every survey.

RINEX Import and Export

This feature enables users to import the third party GNSS receiver data into our software and post-process it, by using the industry standard RINEX format.

3D Modelling

User can import photogrammetry image data into the software, to achieve 3D modeling, visually presenting geographic information data such as coordinates, areas, and volumes.

Model data can be transformed into different formats and applied with various coordinate parameters based on actual needs, making it adaptable to a wider range of application scenarios.

